


## Getting to the Queen Elizabeth University Hospital and Royal Hospital for Children



Accurate as at August 2017

### About this Guide

This leaflet is to provide you with useful information to help you plan your journey to the Hospitals campus, whether you are a patient, visitor, or member of staff.

### Plan your journey

- <u>\_</u>: www.travelinescotland.com
- 233
- : Download the Traveline Scotland app.
- Traffic Scotland will help you make alternative plans.
- · www. trafficscotland.org

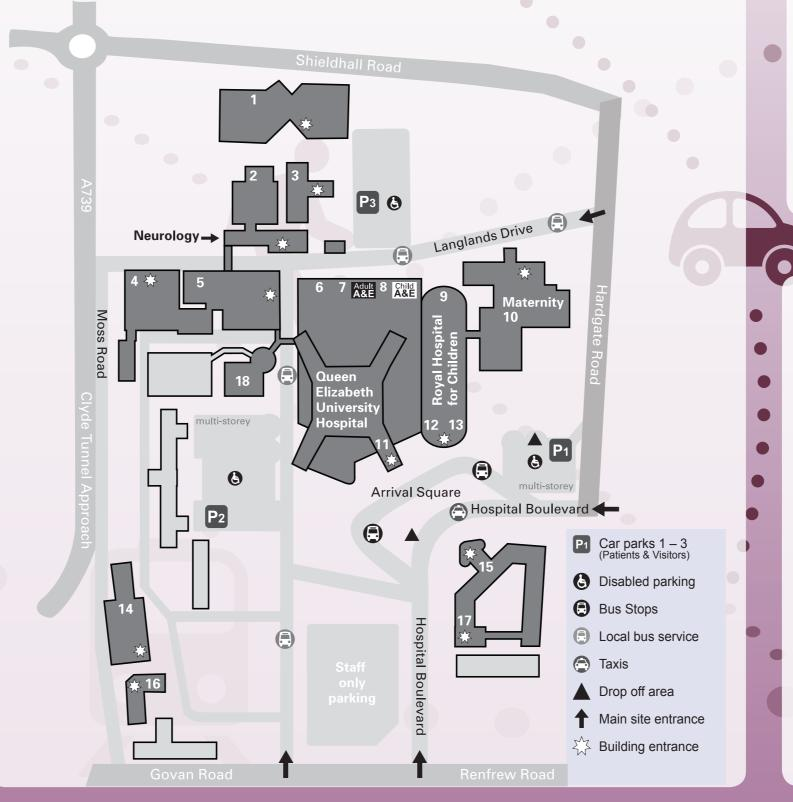
### **Car Parking**

There are drop off and pick up bays at Arrival Square for both cars and taxis. Patient and visitor car parking spaces are located within two multi storey car parks (**P1 and P2**) and at Maternity and Langlands Drive (**P3**). At times the car parks and surrounding roads can be busy and you should consider other travel options such as the bus if it is a suitable alternative. A number of disabled parking bays are available on campus. Car parking is free but there is a 4 hour maximum stay. Car Park attendants are available to provide advice if required.

# **Queen Elizabeth University Hospital Campus**

- 1 Medicine for the Elderly (Langlands)
- 2 Neurology Building and Outpatients
- 3 Physically Disabled Rehabilitation
- 4 Queen Elizabeth Spinal Injuries Unit
- 5 Institute of Neurological Sciences
- 6 Acute Receiving Unit
- 7 Adult Emergency Department
- 8 Children's Emergency Department
- 9 Royal Hospital for Children (RHC)

- 10 Maternity, Neonatal, Gynaecology and Outpatients
- 11 Queen Elizabeth University Hospital
- 12 GP Out-of-Hours Service
- 13 RHC Ward 4 Entrance
- 14 Westmarc
- 15 Clinical Genetics and Pathology
- 16 Podiatry
- 17 Mortuary
- 18 Teaching & Learning Centre



### Cycling

Cycling is a great way to travel to the hospitals. There are shared access routes to the Hospitals campus and cycle hire facilities at Govan Cross, Paisley Road Toll and Partick Interchange. Designated visitor cycle parking and a public bike hire station is located at Arrivals Square.

Visit **www.cyclestreets.net** to get the route that suits you.

### Walking

There is a good network of pedestrian and cycle facilities connecting the Queen Elizabeth University Hospitals to neighbouring communities, Govan bus and subway interchange and Cardonald Train Station. You can access the Queen Elizabeth University Hospitals on foot and by bike to or from the north via the Clyde Tunnel. Recent investment has improved CCTV facilities, signage and secure access and entrances to the tunnel. Please use the online journey planner to plan your route **www.walkit.com**.

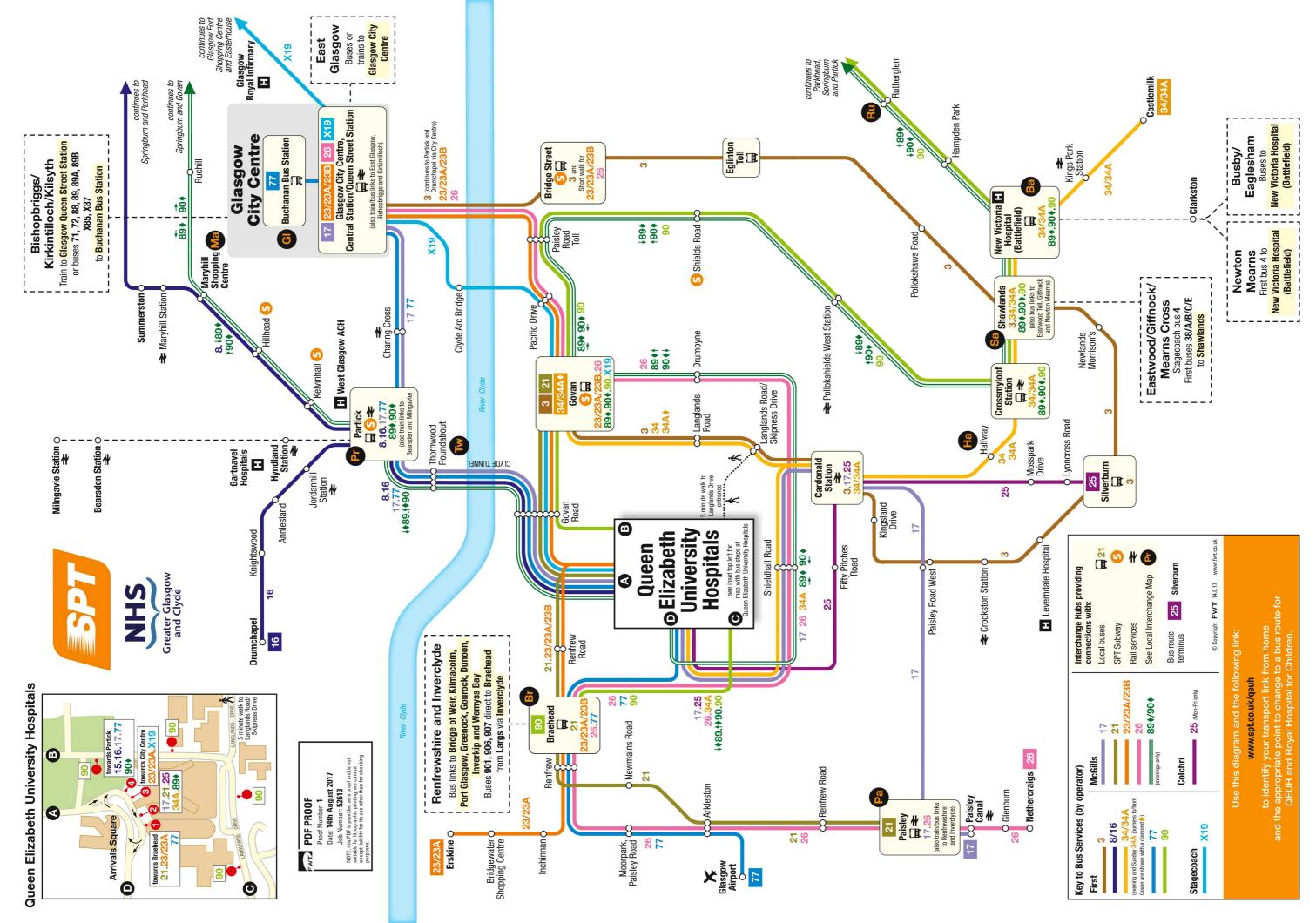
#### **Public Transport**

Please refer to overleaf map for bus routes and services to the Queen Elizabeth University Hospitals. Public transport provides direct access to the Queen Elizabeth University Hospitals and allows interchange with the subway, other bus services and the train at Govan, Partick or in the City Centre. Arrival Square is located in the centre of the Queen Elizabeth University Hospitals site and can be accessed from Govan Road and Hardgate Road.

### Rail

The hospitals are located around 1.2 miles from Cardonald Train Station with regular buses serving the Hospitals. Cardonald Train Station is managed by Scotrail and is on the Inverclyde line linking Wemyss Bay, Gourock and Glasgow Central.

To plan your journey online please use **www.travelinescotland.com** journey planner or visit **www.scotrail.co.uk**.



**MI** • 298776\_2\_0